AGENDA REGULAR DRAINAGE MEETING FEBRUARY 27, 2019 11:30 A.M.

- 1. Open Meeting
- 2. Approve Agenda
- Approve Minutes
 February 13, 2019 Regular Drainage Meeting
 February 13, 2019 DD 25 and DD 1 Bid Letting

Documents:

DD 25 AND DD 1 BID LETTING 2_13_2019 - MINUTES.PDF 2_13_2019 - DRAINAGE MINUTES.PDF

- 4. DD 56 Discuss, With Possible Action, Landowner Concerns Kevin Sheldahl
- 5. DD 25 Lat 3 & DD 1 Award Bid

Documents:

DD 25 AND DD 1 BID TAB AND POSSIBLE AWARD OPTIONS.PDF

- 6. DD 143 Set Rescheduled Landowner Meeting Date And Time
- 7. Approve Utility Permit #2019-1 With Aureon

Documents:

HARDIN COUNTY DRAINAGE DISTRICTS PERMIT.PDF 19-02-26_TFTC_ALDEN TO ACKLEY_REVIEW_FOR PERMITTING.PDF

- 8. Other Business
- 9. Adjourn Meeting

DD 25 AND DD 1 BID LETTING

2/13/2019 - Minutes

1. Open Meeting

Hardin County Board of Supervisors Chairman, Renee McClellan, opened the meeting. Also present were Supervisors, Lance Granzow and BJ Hoffman; Jory McDowell with McDowell and Sons; Jeremy Maas with Gehrke Inc; Lee Gallentine and James Sweeney with Clapsaddle-Garber Associates (CGA); Hardin County Conservation Director, Wes Wiese; Drainage Clerk, Tina Schlemme.

2. Approve Agenda

Hoffman moved, Granzow seconded to approve the agenda as presented. All ayes. Motion carried.

3. Introductions/Attendance

Introductions were made and attendance verified.

4. Open Bids

Gallentine opened the bids, in addition to verifying that the bids and bid bonds were all in order.

	Gehrke, Inc	McDowell & Sons
DD 25 Main Bid	\$ 47,700.00	\$ 31,050.00
DD 25 Lat 3 Base Bid	\$221,556.25	\$102,697.30
DD 25 Lat 3 Alt Bid	\$229,356.25	\$108,937.30
DD 25 Lat 3 Add'l Base Bid	\$ 97,225.00	\$ 46,464.00
DD 25 Lat 3 Add'l Alt Bid	\$106,765.00	\$ 54,944.00
DD 1 Main Bid	\$ 99,080.00	\$ 54,005.00

5. Possible Action

Hoffman moved, Granzow seconded for CGA to check the math of each bidder and to award the bid at the next regular drainage meeting. It was discussed that McDowell and Sons appear to be the low bidder before math checks. All ayes. Motion carried.

6. Other Business

None.

7. Adjourn Meeting

Hoffman moved, Granzow seconded to adjourn the meeting. All ayes. Motion carried.

REGULAR DRAINAGE MEETING

2/13/2019 - Minutes

1. Open Meeting

Hardin County Board of Supervisors Chairperson, Renee McClellan, opened the meeting. Also present were Supervisors, Lance Granzow and BJ Hoffman; Hardin Conservation Director, Wes Wiese; Lee Gallentine and James Sweeney with Clapsaddle-Garber Associates (CGA); Drainage Clerk, Tina Schlemme.

2. Approve Agenda

Hoffman moved, Granzow seconded to approve the agenda as presented. All ayes. Motion carried.

3. Approve Minutes

Hoffman moved, Granzow seconded to approve the minutes of the February 6, 2019 regular drainage meeting. All ayes. Motion carried.

4. DD 52 - Discuss, With Possible Action, Updates To Project

Schlemme updated the Trustees that Attorney, Mike Richards, stated he has spoken with Shawn Piel, on behalf of Piel Manufacturing, and he has agreed to sign a consent to remove trees. There should no longer be a need for the petition to be filed once signed.

- DD 56 Acknowledge Receipt Of Engineer's Report And Set Hearing Date
 Granzow moved, Hoffman seconded to acknowledge receipt of the Engineer's Report dated February 8, 2019 and
 to set the hearing date as Wednesday, March 27, 2019 at 1:00 pm in the large conference room of the courthouse.
 All ayes. Motion carried.
- 6. DD 86 Discuss, With Possible Action, Repair Summary For Work Order #172 Gallentine updated the Trustees that all the work was complete for Work Order #172 except that the tree with the picnic table around it is still there. Hoffman moved, Granzow seconded for Schlemme to send a final notice to the landowner, via certified mail, to take the tree down or sign a tree agreement, or the tree will be removed by the district. All ayes. Motion carried.
- 7. DD 148 Discuss, With Possible Action, Current Classification
 Schlemme presented the current classification with acres to show the range of averages. The Trustees and
 Gallentine agreed it did not appear to be equitable by the data. Hoffman moved, Granzow seconded for CGA to
 begin the reclassification process for the main and laterals of the district. All ayes. Motion carried.

8. Other Business

DD 148 - Schlemme updated the Trustees that she found the culvert crossing in Section 8 of Etna Township was paid for during the original project in 1944. Gallentine provided input that his opinion is if the culvert was paid for by the district, then it's always the district's responsibility to repair and maintain. The Trustees agreed that CGA should include the crossing in the project specifications.

DD 143 - Schlemme asked for guidance on dates to reschedule the landowners meeting that was canceled due to inclement weather on Tuesday, February 12, 2019. The Trustees agreed for Schlemme to contact Radcliffe Mayor, Taylor Roll, for suggested in the first couple weeks of March.

It was discussed that the regular drainage meeting for the following week on February 20th, will not be held. Schlemme is to contact IRUA to inform them of the date change to February 27th.

9. Adjourn Meeting

Hoffman moved, Granzow seconded to adjourn the meeting. All ayes. Motion carried.

	EYOR
7	SURV
	3 · LANE
	ENGINEERS • LAND SURVEYOR
	ENG

McDowell and Sons Contractors, Inc 10214 Hwy 65 Iowa Falls, IA 50126	Unit Bid Price Price	70.00 \$ 18,200.00 500.00 \$ 7,000.00 600.00 \$ 1,200.00 10.00 \$ 2,600.00 3,500.00 \$ 1,050.00 1,000.00 \$ 1,000.00	30.00 \$ 23,400.00 380.00 \$ 41,800.00 77.00 \$ 10,395.00 1,750.00 \$ 3,445.00 350.00 \$ 1,400.00 600.00 \$ 2,400.00 1,000.00 \$ 1,000.00 6,500.00 \$ 6,500.00 5,500.00 \$ 6,500.00 6,500.00 \$ 6,500.00 8 1,000.00 1,000.00 \$ 6,500.00 </th <th>38.00 \$ 29,640.00 380.00 \$ 41,800.00 1,750.00 \$ 41,800.00 325 \$ 3,445.00 5,250.00 \$ 1,400.00 5,250.00 \$ 1,400.00 6,00.00 \$ 2,400.00 1,000.00 \$ 1,000.00 5,500.00 \$ 1,000.00 6,500.00 \$ 6,500.00 6,500.00 \$ 6,500.00 8 3300.00 3300.00 \$ 300.00</th> <th>30.00 \$ 350.00 \$ 350.00 \$ 350.00 \$ 4.000.00 \$ 38.00 \$ 350</th> <th>55.00 \$ 450.00 \$ 450.00 \$ 450.00 \$ \$ 450.00 \$ \$ 1,750.00 \$ \$ 350.00 \$ \$ 1,000.00 \$ \$ 1,000.00 \$ \$ 1,000.00 \$ \$ \$ 1</th>	38.00 \$ 29,640.00 380.00 \$ 41,800.00 1,750.00 \$ 41,800.00 325 \$ 3,445.00 5,250.00 \$ 1,400.00 5,250.00 \$ 1,400.00 6,00.00 \$ 2,400.00 1,000.00 \$ 1,000.00 5,500.00 \$ 1,000.00 6,500.00 \$ 6,500.00 6,500.00 \$ 6,500.00 8 3300.00 3300.00 \$ 300.00	30.00 \$ 350.00 \$ 350.00 \$ 350.00 \$ 4.000.00 \$ 38.00 \$ 350	55.00 \$ 450.00 \$ 450.00 \$ 450.00 \$ \$ 450.00 \$ \$ 1,750.00 \$ \$ 350.00 \$ \$ 1,000.00 \$ \$ 1,000.00 \$ \$ 1,000.00 \$ \$ \$ 1
Gehrke Inc. 1405 21st Ave Eldora, Iowa 50627	Unit Bid Price Price	\$ 115.00 \$ 29,900.00 \$ \$ \$ 750.00 \$ \$ 10,500.00 \$ \$ \$ 1,200.00 \$ \$ \$ 5,000.00 \$ \$ 2,000.00 \$ \$ \$ 2,000.00 \$ \$ \$ \$ 2,000.00 \$ \$ \$ \$ \$ \$ \$ \$ \$ \$ \$ \$ \$ \$ \$ \$ \$	\$ 70.00 \$ 54,600.00 \$ 88,000.00 \$ 88,000.00 \$ 88,000.00 \$ 81,350.00 \$ 14,850.00 \$ \$ 750.00 \$ 3,000.00 \$ \$ 750.00 \$ \$ 750.00 \$ \$ 30,000.00 \$ \$ 30,000.00 \$ \$ 125.00 \$ \$ 500.00 \$ \$ \$ 500.00 \$ \$ \$ \$ 500.00 \$ \$ \$ \$ \$ \$ \$ \$ \$ \$ \$ \$ \$ \$ \$ \$ \$	\$ 80.00 \$ \$ 800.00 \$ \$ 1,350.00 \$ \$ 750.00 \$ \$ 3,000.00 \$ \$ 750.00 \$ \$ 750.00 \$ \$ 125.00 \$ \$ 30,000.00 \$ \$ 5000.00 \$ \$ 5000.00 \$ \$ 5000.00 \$ \$ 5000.00 \$ \$ 5000.00 \$	\$ 70.00 \$ \$ \$ 3,000.00 \$ \$ \$ 750.00 \$ \$ \$ 3,000.00 \$ \$ \$ \$ 750.00 \$ \$ \$ \$ 750.00 \$ \$ \$ \$ \$ 750.00 \$ \$ \$ \$ \$ 750.00 \$ \$ \$ \$ \$ 750.00 \$ \$ \$ \$ \$ 750.00 \$ \$ \$ \$ \$ 750.00 \$ \$ \$ \$ \$ 750.00 \$ \$ \$ \$ \$ \$ 750.00 \$ \$ \$ \$ \$ \$ 750.00 \$ \$ \$ \$ \$ \$ \$ \$ \$ \$ \$ \$ \$ \$ \$ \$ \$ \$	\$ 100.00 \$ \$ \$ \$ 1,400.00 \$ \$ \$ \$ 700.00 \$ \$ \$ \$ \$ 700.00 \$ \$ \$ \$ \$ 750.00 \$ \$ \$ \$ \$ \$ 1,000.00 \$ \$ \$ \$ \$ \$ \$ 5,000.00 \$ \$ \$ \$ \$ \$ 5,000.00 \$ \$ \$ \$ \$ \$ 5,000.00 \$ \$ \$ \$ \$ \$ \$ 5,000.00 \$ \$ \$ \$ \$ \$ \$ \$ 5,000.00 \$ \$ \$ \$ \$ \$ \$ \$ \$ \$ \$ \$ \$ \$ \$ \$ \$
REPAIRS TO MAIN TILE AND LATERAL 3 TILE DD#25 & REPAIRS TO MAIN TILE DD#1, HARDIN COUNTY FEBRUARY 13, 2019 CLAPSADDLE-GARBER ASSOCIATES	Estimated Otion Onit	260 LF on the state of the stat	780 LF 110 LF 135 LF 3 EA 1060 LF 4 EA 4 EA 2 STA 737 LF 73 LF 73 LF 73 LF 1 LS 737 STA 1 EA 1 LS 737 STA 1 EA		## 1060 LF ## 6A #	123 LF 50 LF 50 LF 3 EA 1 EA 1 EA 1 EA 2 STA 49 LF 60 LF 1 LS 0.3 AC 1 LS 1 ES 85,055.00 8 85,055.00 8 149,161.30 8 234,216.30
PROJECT: LAND SURVEYORS BATE: ENGINEER:	Item No.	VISION BID 24" Ø RCP Tile Type PC-2 Concrete Orivate Tile Connectii Tile Removal Permanent Seeding Seeding Warranty	LATERAL 3 DIVISION BASE BID 101 12" Ø Polypropylene Tile 102 24" Ø Steel Casing (Jack & Bore) 103 12" Ø DIP Tile 104 Intake Junction Structure 105 CCTV Tile Inspection 106 Type PC-2 Concrete Collar 107 Private Tile Connection 108 Grading 109 Tile Removal 110 Tile Abandonment 111 12" Ø Hickenbottom Intake 112 RR Permitting, Flagging, Insurance, Coordination 113 Locate Existing Lateral Tile 114 Intake Removal 115 LATERAL 3 DIVISION BASE BID TOT		ION ADDITIONAL FOR Polypropylene Tile PC-2 Concrete Collar te Tile Connection ing Phickenbottom Intake Existing Lateral Tile SION ADDITIONAL OF REP Tile PC-2 Concrete Collar te Tile Connection ing Removal Pickenbottom Intake Existing Lateral Tile PC-2 Concrete Collar te Tile Connection ing Removal ADDITIONAL AI ADDITIONAL AI ADDITIONAL AI	MAIN 1 DIVISION BID 301 24" Ø Polypropylen 302 34" Ø Steel Casing, 303 22 ½° x 24" Ø Polyj 304 11 ¼° x 24" Ø Polyj 305 Intake Junction Stru 306 Type PC-2 Concrete 307 Private Tile Connec 308 Grading 310 Tile Removal 311 Traffic Control 312 Seeding 313 Seeding 314 12" Ø Hickenbotton Total



HARDIN COUNTY DRAINAGE DISTRICT UTILITY PERMIT APPLICATION

Applicant:	Aureon				
дрисан.	Company Name				
	7760 Office Plaza Drive	e South			
	Address				
	West Des Moines	IA	50266		
	City	State	Zip		
Applicant Contact:	Jeff Klocko		(515)830	_ 0445
	Name		Phone		
	Jeff.klocko@aureon.com	m			
	Email				
Utility Type:	Fiber optics				
Drainage District(s) Cro	essed: 4, 18, 39, 68, 6	69, 98, 113, 120 Ext 5, F-H 1,	F-H 2, F-H 3-47, F-	-H 4-53	
Facilities Crossed (spec		_at 1/2/4/6, 18-Main, 39-Main, 69 - 		eral/US-65(?), F-	H 2-Main, F-H 3-47-Lat 5/1
Description of Work:		w of (1)-HDPE orange condu		r cable.	
(Location plan of proposed utility must be attached.)	Please see attached pla	n set.			
operate and maintain ut attached Requirements	tilities on, over, across of for Construction On, O	proval is hereby requested or beneath established Ha over, Across or Beneath Es ocation of the permit by the	rdin County Drain stablished Drainag	age Districts, ge District. Fa	subject to the ilure to comply
Applicant Signa	ature		Date		
Submit Form and Locati	ion Plan To:	Hardin County Auditor's Attn: Drainage Clerk 1215 Edgington Ave, St Eldora, IA 50627 Fax (641) 939-8225 drainage@hardincounty	uite 1		
					For Office Use Only
Application Approval:					, or office ose offly

Board of Supervisor Chairman, Acting as Drainage District Trustee

APPROVED PERMIT #: _

REQUIREMENTS FOR CONSTRUCTION ON, OVER, ACROSS OR BENEATH ESTABLISHED DRAINAGE DISTRICT

Upon issuance of a permit for utilities on, over, across or beneath established Hardin County Drainage Districts, the applicant shall be governed by these requirements and shall comply with all conditions contained herein.

- 1. The Applicant shall furnish the Drainage District, or its representative, plats showing the exact location of the proposed construction. If it is found that such locations are in conflict with the present or proposed facilities and that a more desirable location is possible, the Applicant shall review such possible alignment changes. **No construction is to commence with the drainage facility without an approved application.**
- 2. Applicant shall comply with Iowa One-Call requirements prior to commencing any work.
- 3. The Drainage District shall provide Applicant access to maps or other information regarding the location of all known drainage district facilities so that reasonable care may be taken by Applicant to avoid un-necessary damage to said drainage district facilities.
- 4. The Applicant shall hold the Drainage District harmless from any damage that may result to the Drainage District facility because of the construction or maintenance of the utility, and shall reimburse the Drainage District for any expenditures that the Drainage District may have to make on said Drainage District facilities resulting from Applicant's construction and installation of utilities, or their subsequent repair or modification.
- 5. The Applicant shall take all reasonable precaution during the construction of said utility to protect and safeguard the lives and property of the public and adjacent property owners and shall hold the Drainage District harmless from any damages or losses that may be sustained by adjacent property owners on account of such construction operations. Further, Applicant agrees to replace, repair or reimburse all damages to private property occasioned by Applicant's installation of subsequent modification or repairs.
- 6. The Drainage District assumes no responsibility for damages to the Applicants property occasioned by any construction or maintenance operation of said Drainage District facilities, subsequent to Applicants installation.
- 7. A copy of a certificate of insurance naming the County/Drainage District as additional insured for their permit work shall be provided to the County Auditor prior to installation. The limit of liability under the insurance policy shall not be less than \$1,000,000 per occurrence.
- 8. The Applicant agrees to give the Drainage District twenty-four (24) hours (Saturday and Sunday excluded) notice of its intention to commence construction on any lands within the jurisdiction of the Drainage District. Said notice shall be made in writing to the County Auditor or to the designated Drainage District representative.
- The Applicant agrees to place permanent, visible markers or monuments at locations where utility crosses
 Drainage District facilities. These monuments or markers shall identify the owners name, address and phone
 number.
- 10. The Drainage District Trustees may appoint a representative to inspect and approve all construction across Drainage District facilities as part of this permit. All compensation, wages, mileage and other expenses for this representative will be paid by the Applicant. It will be the responsibility of the Applicant to make all contacts with private parties (adjacent owners/operators) to determine the location of private drainage facilities. Said representative will also inspect all crossing of Drainage District facilities and may, if required, observe the crossing of private drainage facilities, and shall have the authority to require the Applicant to excavate and expose the crossing of any Drainage District facility where the representative believes it prudent to visually examine Applicants crossing of the Drainage District facility. Further, said representative has the authority to suspend construction and installation by the Applicant within any Drainage District jurisdiction by verbal order to the contractor at the site and a telephone call to Applicants contact person listed on page 1 within six (6) hours of the verbal order.



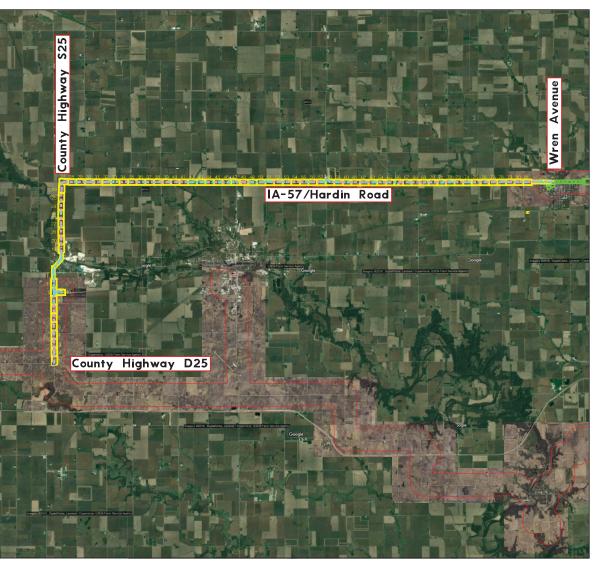
- 11. The construction and maintenance of Applicants installation shall be carried on in such a manner as to not interfere with or interrupt the function of said Drainage District facilities without the express written consent of the Drainage District Representative. In the event it becomes necessary to temporarily stop the flow of water, the following shall be completed by the Applicant:
 - a. If the crossing involves a tile line, the replacement of tile with approved materials, in the manner approved by the Drainage Districts designated representative, shall be performed as rapidly as possible. If the approved method of repair is impossible and the volume of water flowing in the tile is sufficient to create the possibility of crop loss or property damage, the Contractor will be permitted to temporarily block the tile line to prevent the flow of this tile water into the pipeline, or tile line ditch. In the event this tile line is so temporarily blocked, the Contractor will be expected to provide sufficient pumping equipment to pump the impounded tile water across the construction ditch to the undisturbed tile line. Such temporary blockages of said Drainage District tile lines will be removed a rapidly as possible and any tile repairs caused by this blockage will be immediately repaired at the Applicants expense.
 - b. If the crossing involves an open ditch that is carrying sufficient flow of water to make it necessary to place a temporary dam across said open ditch, such temporary dams may be constructed only upon approval from the Drainage District designated representative. The maximum elevation of this impounded water shall be determined by the designated Drainage District representative and all excess water must be allowed to flow across the construction ditch through either a closed metal culvert pipe or by pumping. All temporary dam structures are to be removed as soon as the crossing is completed. The construction and removal of these dams shall be in such a manner that the smooth and efficient function of the drainage ditch is not impaired, with all costs and damages borne by Applicant.
- 12. The Applicant will at any time subsequent to the commencement of construction, and at Applicants sole expense, reconstruct or replace its installation as may be necessary to conform to new grade or alignments resulting from maintenance or construction operations by the Drainage District in connection with any of its drainage facilities. Applicant agrees to do this within forty-five (45) days of receipt of written request from the Drainage District, or such longer time period as the Drainage District may specify, without cost to the Drainage District. Such reconstruction or realignment of Applicants improvements shall be made in accordance with and approved by the Drainage District or its designated representative. If the Applicant is unable to comply within the time period specified above, the Drainage District may cause the work to be done and the Applicant will pay the cost thereof upon receipt of a statement of such costs.
- 13. CROSSING OF OPEN DITCH FACILITIES. Utility crossings shall be constructed as follows, as directed by the designated representative of the Drainage District:
 - a. Passage of installation in a horizontal plane five feet (5') below design grade of drainage ditch, as established by the Drainage District representative.
 - b. The above depth to extend to a point two (2) times the design base width of ditch either side of centerline of drainage ditch (measured along the centerline of utility) unless the existing base width is greater than the design bases width. If the existing base width is greater than the design with, the depth is to extend to a point two (2) times the existing width.
 - c. The rate of slope for transition from normal utility laying depth of crossings of drainage ditches shall not be steeper than 4:1.
 - d. If such ditch crossings occur at points of outlets of Drainage District or private tile lines or within twenty-five feet (25') of said outlets, such outlets must be relocated to a point not less than twenty-five feet (25') from such crossings. Such relocations shall be at the expense of the Applicant and as directed by the representative of the Drainage District.



- 14. CROSSING OF DRAINAGE DISTRICT TILE LINES. Utility crossings shall be constructed as follows, as directed by the designated representative of the Drainage District:
 - a. All proposed installations must be placed under the existing Drainage District tile lines. These requirements may be waived only upon the review by and approval of the designated representative of the Drainage District. Such waiver must be in writing.
 - b. A minimum of one foot (1') clearance below existing Drainage District facilities must be maintained.
 - c. At all crossings of Drainage District tile lines with the proposed utility, one of the following must be used:
 - i. Replace Drainage District tile with reinforced concrete pipe of same or larger diameter than existing tile. Concrete pipe to be 2,000 D strength (lowa Department of Transportation approved) with standard tongue and groove joints. Pipe to have a minimum of three (3) bolt-type connectors at each joint.
 - ii. Replace Drainage District tile with cathodic protected corrugated metal pipe. Diameter of corrugated metal pipe to be a minimum of two inches (2") larger than outside diameter of tile line being replaced. (Specifications regarding gage, cathodic protection and other details to be subject to review and approval.)
 - iii. Dual wall plastic with specific approval of Drainage District representative.
 - iv. Bore new utility installation; maintain existing tile in an undisturbed state.
 - d. The length of tile to be replaced by any of the above alternates is as follows:
 - i. Eight-inch (8") tile and smaller: Six feet (6') either side of centerline of proposed installation, measured at right angles to the centerline of installation.
 - ii. Ten inch (10") tile and larger: Ten feet (10') either side of centerline of proposed installation, measured at right angles to the centerline of installation.
 - e. At all crossings of Drainage District tile lines where the Drainage District and private tile lines are damaged by the construction, maintenance or repair of Applicants installation shall be repaired as directed by the Drainage Districts designated representative.
- 15. This permit is subject to existing regulations and statutes of the State of Iowa and future regulations, which may be promulgated or enacted.
- 16. This application is subject to revocation by Hardin County, if in its judgment it is necessary for legitimate purposes. In such event, written notice shall be provided to permit holder.
- 17. Applicant agrees to pay all other legitimate costs, fees and expenses associated with its crossing of the Drainage District facility, including but not limited to, publication costs, engineering costs and legal service costs. Said costs will be paid within thirty (30) days of the mailing of the statements to the Applicant.
- 18. Applicant agrees to provide a copy of as-built plan of the utility route and location, showing route changes that may have taken place during construction.
- 19. Applicant agrees to include a copy of these requirements to all bidding specifications; or if the construction and installation contract has been let by the time this permit is approved, Applicant agrees to provide a copy of these requirements to the contractor and to advise them that they are bound by the terms of these requirements.

	PROJECT COORDINATION CONTACTS			
NAME	AGENCY	PHONE NUMBER	EMAIL	
JEFF KLOCKO	AUREON	515-830-0445	JEFF.KLOCKO@AUREON.COM	
ANGELA SILVEY	HARDIN COUNTY	641-858-3182	ASILVEY@HARDINCOUNTYIA.GOV	
J WADDINGHAM	FRANKLIN COUNTY	515-689-7717	JWADDINGHAM@CO.FRANKLIN.IA.US	
LORRIE WATTS	CITY OF ALDEN	515-859-3344	CITYCLERK@CITYOFALDENIOWA.COM	
LEE GALLENTINE	CITY OF ACKLEY	515-689-5339	LGALLENTINE@CGACONSULTANTS.COM	
KEVIN SCHLESKY	IOWA DOT DISTRICT 1	515-663-6363	KEVIN.SCHLESKY@IOWADOT.US	
TINA SCHLEMME	HARDIN COUNTY DRAINAGE DISTRICT	641-939-8111	TSCHLEMME@HARDINCOUNTYIA.GOV	

HARDIN COUNTY, IOWA AUREON







PRIOR TO CONSTRUCTION:

CALL 811 FOR LOCATION OF UNDERGROUND TELEPHONE, ELECTRIC, GAS MAINS, CABLE TELEVISION AND OTHER UTILITIES.

EXISTING UNDERGROUND AND OVERHEAD UTILITIES AND DRAINAGE STRUCTURES HAVE BEEN PLOTTED FROM AVAILABLE INFORMATION AND THEREFORE, THEIR LOCATIONS MUST BE CONSIDERED APPROXIMATE ONLY. IT IS THE RESPONSIBILITY OF THE INDIVIDUAL CONTRACTORS TO EXACTLY LOCATE AND PROTECT EACH EXISTING UTILITY BEFORE AND DURING ACTUAL CONSTRUCTION.







PERMITS REQUIRED		
SHT. NO.	DESCRIPTION	
F.1-F.86	HARDIN COUNTY	
F.27-F.86	FRANKLIN COUNTY	
F.12-F.18	CITY OF ALDEN	
F.82-F.87	CITY OF ACKLEY	
F.9	CHICAGO CENTRAL RAILROAD	
F.18, F.51	UNION PACIFIC RAILROAD	
F.1–F.4, F.17, F.18 F.26–F.28, F.42, F.46, F.58, F.59, F.72, F.79, F.79	FLOODPLAIN	
F.47-F.86	IOWA DOT	
F.1–F.2, F.4, F.7, F.23, F.33, F.36, F.37, F.38, F.46, F.47, F.50, F.51, F.62, F.64, F.65	HARDIN COUNTY DRAINAGE DISTRICT	

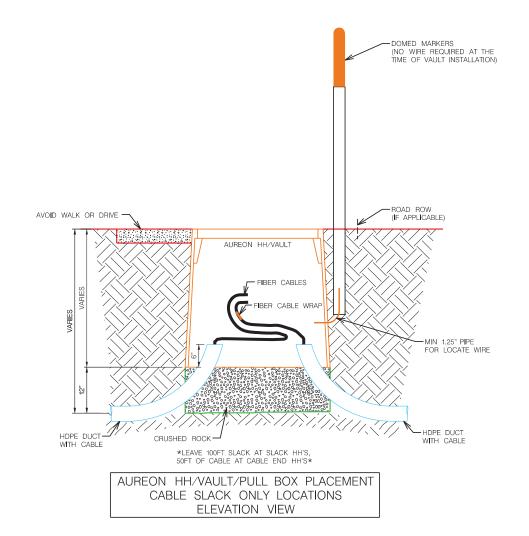
SHT. NO.	SHEET INDEX
C.1	COVER SHEET
G.1	GENERAL NOTES & SUMMARY OF QUANTITIES
D.1	DETAILS
DD.1	DRAINAGE DISTRICT REQUIREMENTS
F.1-F.87	FIBER DESIGN

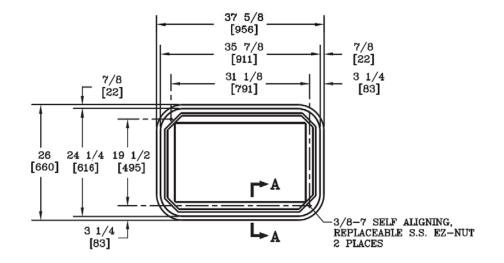


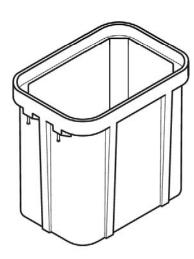
I hereby certify that this engineering document was prepared by me or under my direct personal supervision and that I am a duly licensed Professional Engineer under the laws of the State of lowa.

Signature	Date
Gregory T. Seib	
Printed or Typed Name	
23179	
License Number	
My license renewal date is December 3	31. 2018

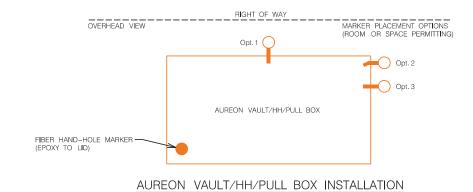
Pages or sheets covered by this seal: C.1. G.1. D.1. F.1-F.87







AUREON QUAZITE 24X36X36 DETAIL



DRAINAGE DISTRICT PROJECT NOTES

- THE DRAINAGE TILES SHOWN WITHIN THESE PLANS ARE ONLY AN APPROX. LOCATION AND SHOULD BE FIELD LOCATED WITH THE HELP OF THE HARDIN COUNTY DRAINAGE DISTRICT REPRESENTATIVE.
- REFER TO HARDIN COUNTY DRAINAGE DISTRICT OFFICE FOR ANY RELATED QUESTIONS.



1215 EDGINGTON AVE., SUITE 1

ELDORA, IA 50627

REQUIREMENTS FOR CONSTRUCTION ON, OVER, ACROSS OR BENEATH ESTABLISHED DRAINAGE DISTRICT

Upon issuance of a permit for utilities on, over, across or beneath established Hardin County Drainage Districts, the applicant shall be governed by these requirements and shall comply with all conditions contained herein.

- The Applicant shall furnish the Drainage District, or its representative, plats showing the exact location of the
 proposed construction. If it is found that such locations are in conflict with the present or proposed facilities and
 that a more desirable location is possible, the Applicant shall review such possible alignment changes. No
 construction is to commence with the drainage facility without an approved application.
- 2. Applicant shall comply with Iowa One-Call requirements prior to commencing any work.
- The Drainage District shall provide Applicant access to maps or other information regarding the location of all known drainage district facilities so that reasonable care may be taken by Applicant to avoid un-necessary damage to said drainage district facilities.
- 4. The Applicant shall hold the Drainage District harmless from any damage that may result to the Drainage District facility because of the construction or maintenance of the utility, and shall reimburse the Drainage District for any expenditures that the Drainage District may have to make on said Drainage District facilities resulting from Applicant's construction and installation of utilities, or their subsequent repair or modification.
- 5. The Applicant shall take all reasonable precaution during the constructior of said utility to protect and safeguard the lives and property of the public and adjacent property owners and shall hold the Drainage District harmless from any damages or losses that may be sustained by adjacent property owners on account of such construction operations. Further, Applicant agrees to replace, repair or reimburse all damages to private property occasioned by Applicant's installation of subsequent modification or repairs.
- The Drainage District assumes no responsibility for damages to the Applicants property occasioned by any
 construction or maintenance operation of said Drainage District facilities, subsequent to Applicants installation.
- A copy of a certificate of insurance naming the County/Drainage District as additional insured for their permit work shall be provided to the County Auditor prior to installation. The limit of liability under the insurance policy shall not be less than \$1,000,000 per occurrence.
- The Applicant agrees to give the Drainage District twenty-four (24) hours (Saturday and Sunday excluded) notice
 of its intention to commence construction on any lands within the jurisdicton of the Drainage District. Said notice
 shall be made in writing to the County Auditor or to the designated Drainage District representative.
- The Applicant agrees to place permanent, visible markers or monuments at locations where utility crosses
 Drainage District facilities. These monuments or markers shall identify the owners name, address and phone
 number.
- 10. The Drainage District Trustees may appoint a representative to inspect and approve all construction across Drainage District facilities as part of this permit. All compensation, wages mileage and other expenses for this representative will be paid by the Applicant. It will be the responsibility of the Applicant to make all contacts with private parties (adjacent owners/operators) to determine the location of private drainage facilities. Said representative will also inspect all crossing of Drainage District facilities and may, if required, observe the crossing of private drainage facilities, and shall have the authority to require the Applicant to excavet and expose the crossing of any Drainage District facility where the representative believes it pruche to visually examine Applicants crossing of the Drainage District facility. Further, said representative has the authority to suspend construction and installation by the Applicant within any Drainage Districtjurisdiction by verbal order to the contractor at the site and a telephone call to Applicants contact person listed on page 1 within six (6) hours of the verbal order.



1215 EDGINGTON AVE., SUITE 1 ELDORA, IA 50627 (641) 939-8108

- 11. The construction and maintenance of Applicants installation shall be carried on in such a manner as to not interfere with or interrupt the function of said Drainage District facilities without the express written consent of the Drainage District Representative. In the event it becomes necessary to temporarily stop the flow of water, the following shall be completed by the Applicant:
 - a. If the crossing involves a tile line, the replacement of tile with approved materials, in the manner approved by the Drainage Districts designated representative, shall be performed as rapidly as possible. If the approved method of repair is impossible and the volume of water flowing in the tile is sufficient to create the possibility of crop loss or property damage, the Contractor will be permitted to temporarily blocks the tile line to prevent the flow of this tile water into the pipeline, or tile line dich. In the event this tile line is so temporarily blocked, the Contractor will be expected to provide sufficient pumping equipment to pump the impounded tile water across the construction ditch to the undisturbed tile line. Such temporary blockages of said Drainage District tile lines will be removed a rapidly as possible and any tile repairs caused by this blockage will be immediately repaired at the Applicants expense.
 - b. If the crossing involves an open ditch that is carrying sufficient flow of water to make it necessary to place a temporary dam across said open ditch, such temporary dams may be constructed only upon approval from the Drainage District designated representative. The maximum elevation of this impounded water shall be determined by the designated Drainage District representative and all excess water must be allowed to flow across the construction ditch through either a closed metal culvert pipe or by pumping. All temporary dam structures are to be removed as soon as the crossing is completed. The construction and removal of these dams shall be in such a manner that the smooth and efficient function of the drainage ditch is not impaired, with all costs and damages borne by Applicant.
- 12. The Applicant will at any time subsequent to the commencement of construction, and at Applicants sole expense, reconstruct or replace its installation as may be necessary to conform to new grade or alignments resulting from maintenance or construction operations by the Drainage District in connection with any of its drainage facilities. Applicant agrees to do this within forty-five (45) days of receipt of written request from the Drainage District, or such longer time period as the Drainage District may specify, without cost to the Drainage District. Such reconstruction or realignment of Applicants improvements shall be made in accordance with and approved by the Drainage District or its designated representative. If the Applicant is unable to comply within the time period specified above, the Drainage District may cause the work to be done and the Applicant will pay the cost thereof upon receipt of a statement of such costs.
- CROSSING OF OPEN DITCH FACILITIES. Utility crossings shall be constructed as follows, as directed by the designated representative of the Drainage District:
 - Passage of installation in a horizontal plane five feel (5') below design grade of drainage ditch, as established by the Drainage District representative.
 - b. The above depth to extend to a point two (2) times the design base width of ditch either side of centerline of drainage ditch (measured along the centerline of utility) unless the existing base width is greater than the design bases width. If the existing base width is greater than the design with, the depth is to extend to a point two (2) times the existing width.
 - The rate of slope for transition from normal utility laying depth of crossings of drainage ditches shall not be steeper than 4:1.
 - d. If such ditch crossings occur at points of outlets of Crainage District or private tile lines or within twenty-five feet (25') of said outlets, such outlets must be relocated to a point not less than twenty-five feet (25') from such crossings. Such relocations shall be at the expense of the Applicant and as directed by the representative of the Drainage District.



215 EDGINGTON AVE., SUITE 1 ELDORA, IA 50627 (641) 939-8108

- 14. CROSSING OF DRAINAGE DISTRICT TILE LINES. Utility crossings shall be constructed as follows, as directed by the designated representative of the Drainage District:
 - a. All proposed installations must be placed under the existing Drainage District tile lines. These requirements may be waived only upon the review by and approval of the designated representative of the Drainage District. Such waiver must be in writing.
 - b. A minimum of one foot (1') clearance below existing Drainage District facilities must be maintained.
 - c. At all crossings of Drainage District tile lines with the proposed utility, one of the following must be used:
 - Replace Drainage District tile with reinforced concrete pipe of same or larger diameter than
 existing tile. Concrete pipe to be 2,000 D strength (lowa Department of Transportation approved)
 with standard tongue and groove joints. Pipe to have a minimum of three (3) bolt-type connectors
 at each joint.
 - Replace Drainage District tile with cathodic protected corrugated metal pipe. Diameter of corrugated metal pipe to be a minimum of two inches (2") larger than outside diameter of tile line being replaced. (Specifications regarding gage, cathodic protection and other details to be subject to review and approval.)
 - iii. Dual wall plastic with specific approval of Drainage District representative
 - iv. Bore new utility installation; maintain existing tile in an undisturbed state.
 - d. The length of tile to be replaced by any of the above alternates is as follows:
 - Eight-inch (8") tile and smaller: Six feet (6') either side of centerline of proposed installation, measured at right angles to the centerline of installation.
 - Ten inch (10") tile and larger. Ten feet (10") either side of centerline of proposed installation, measured at right angles to the centerline of installation.
 - e. At all crossings of Drainage District tile lines where the Drainage District and private tile lines are damaged by the construction, maintenance or repair of Applicants installation shall be repaired as directed by the Drainage Districts designated representative.
- 15. This permit is subject to existing regulations and statutes of the State of Iowa and future regulations, which may be promulgated or enacted.
- 16. This application is subject to revocation by Hardin County, if in its judgment it is necessary for legitimate purposes. In such event, written notice shall be provided to permit holder.
- 17. Applicant agrees to pay all other legitimate costs, fees and expenses associated with its crossing of the Drainage District facility, including but not limited to, publication costs, engineering costs and legal service costs. Said costs will be paid within thirty (30) days of the mailing of the statements to the Applicant.
- 18. Applicant agrees to provide a copy of as-built plan of the utility route and location, showing route changes that may have taken place during construction.
- 19. Applicant agrees to include a copy of these requirements to all bidding specifications; or if the construction and installation contract has been let by the time this permit is approved, Applicant agrees to provide a copy of these requirements to the contractor and to advise them that they are bound by the terms of these requirements.
















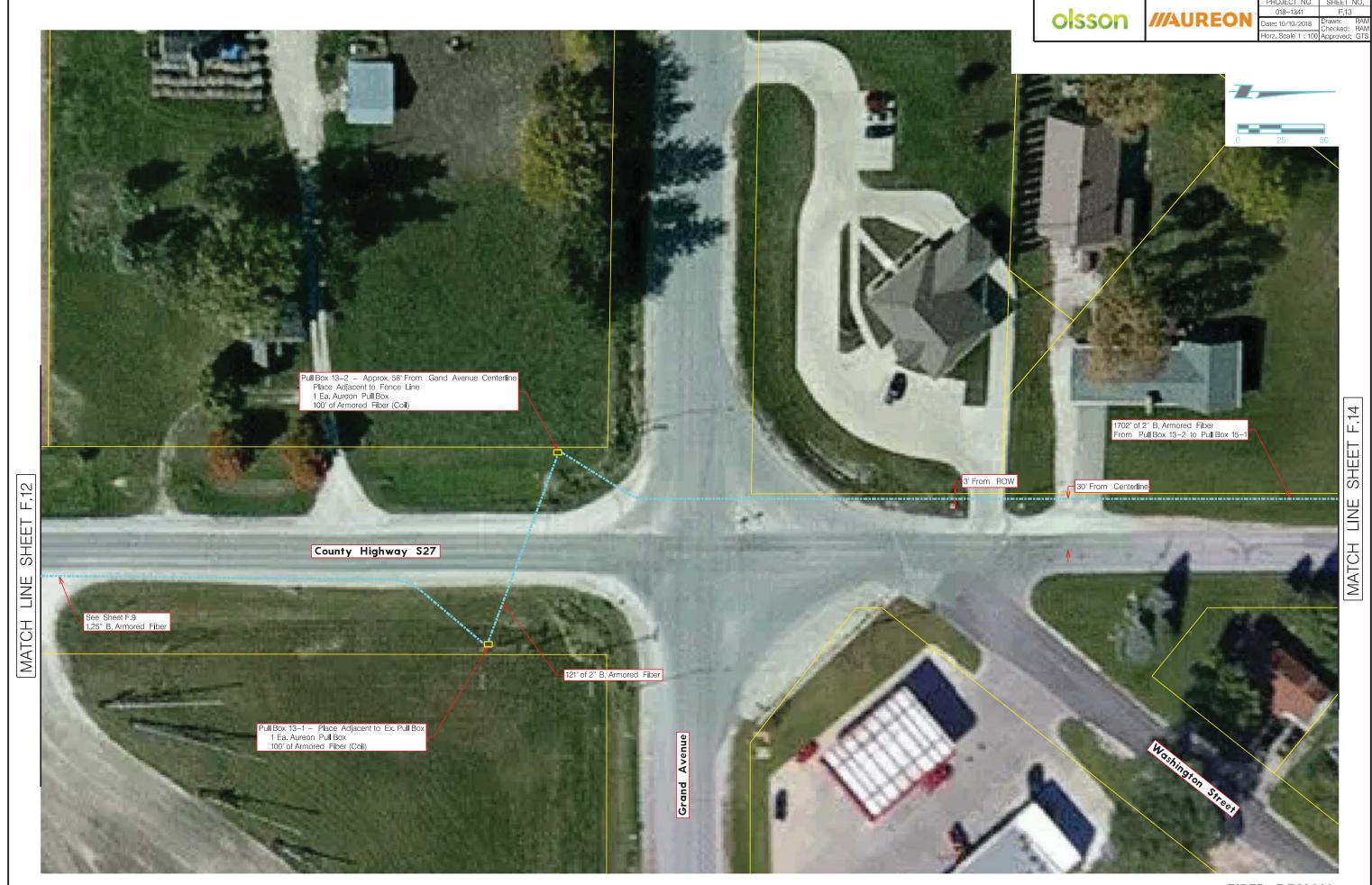






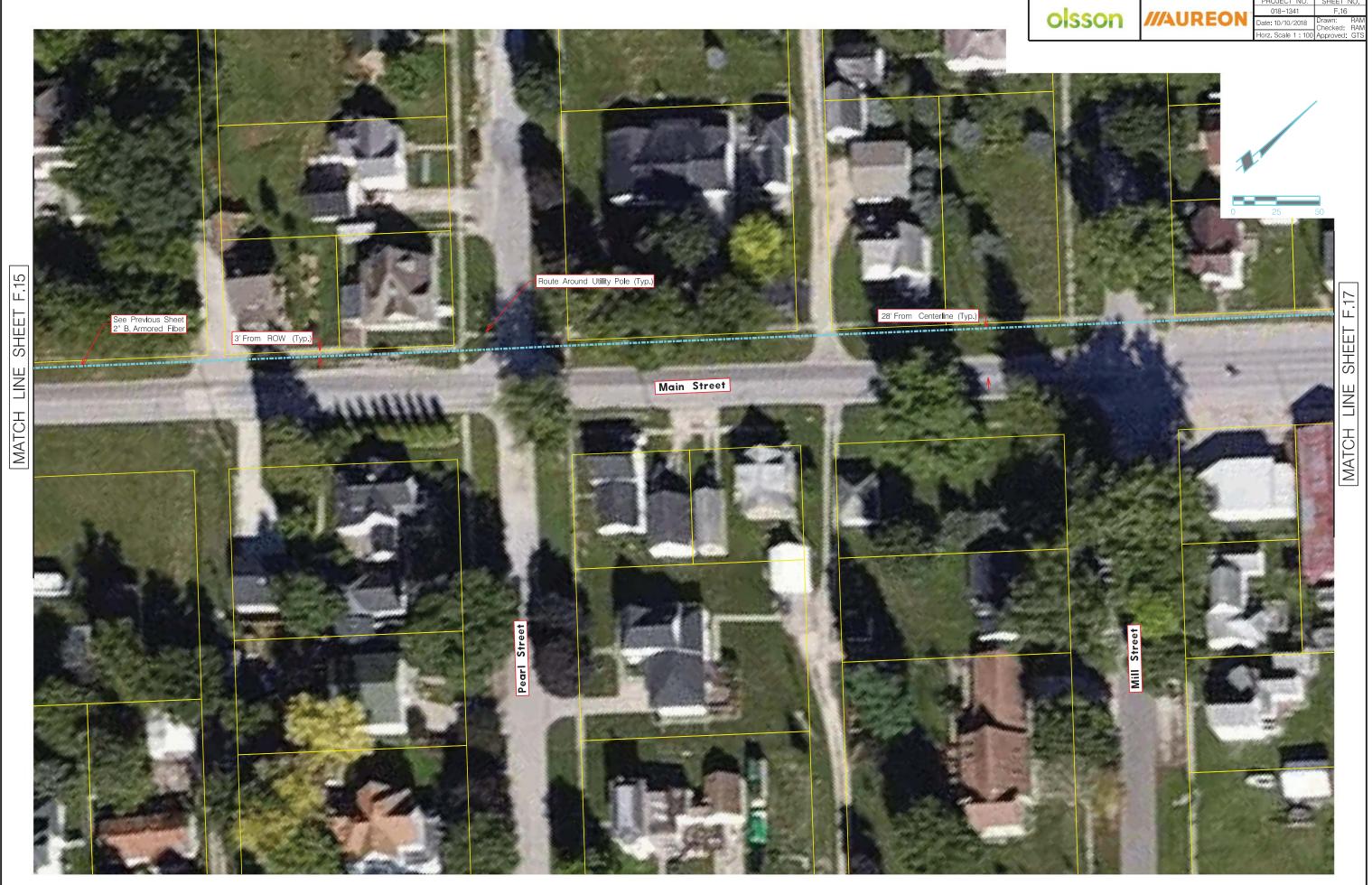





































































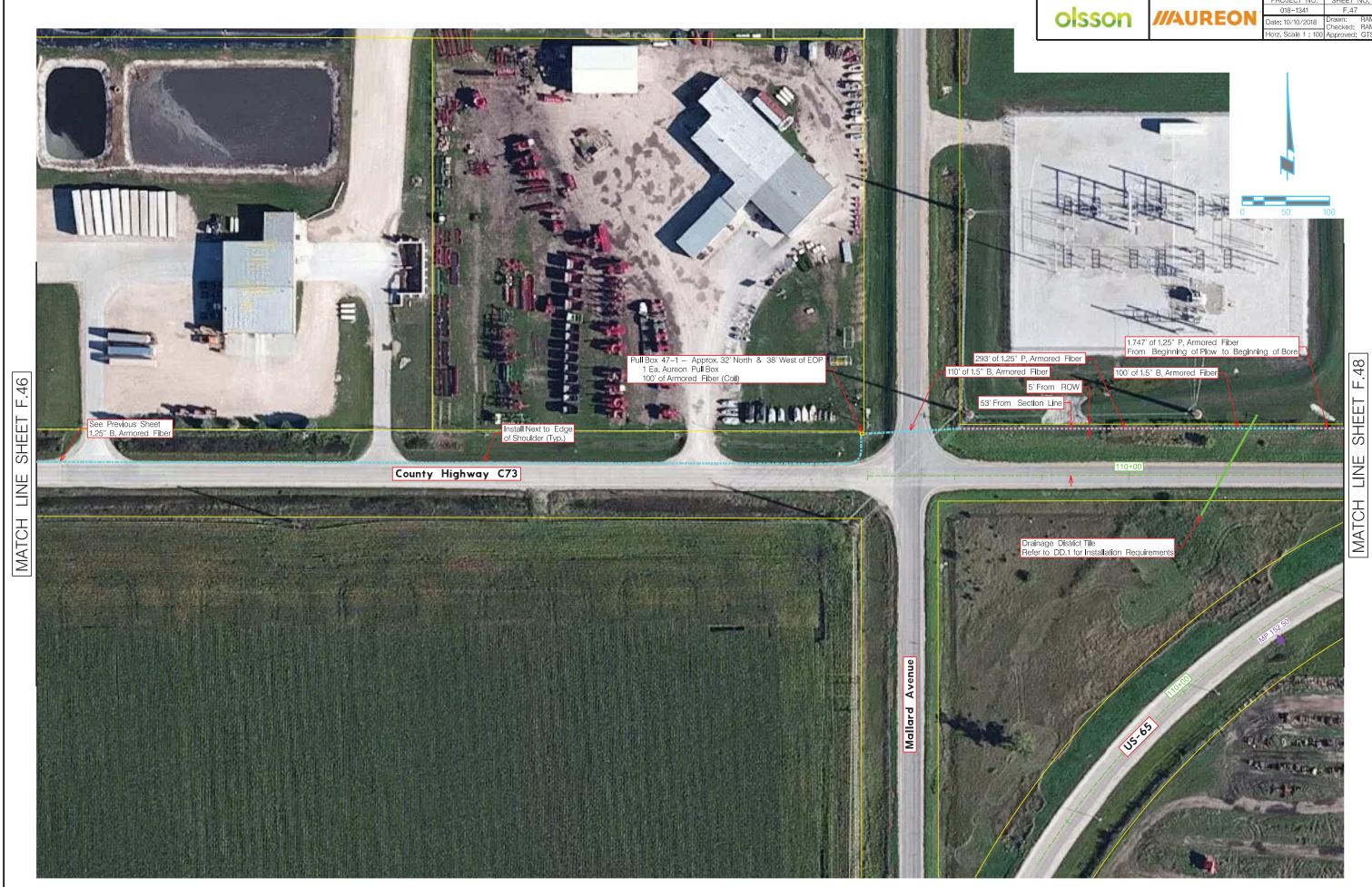






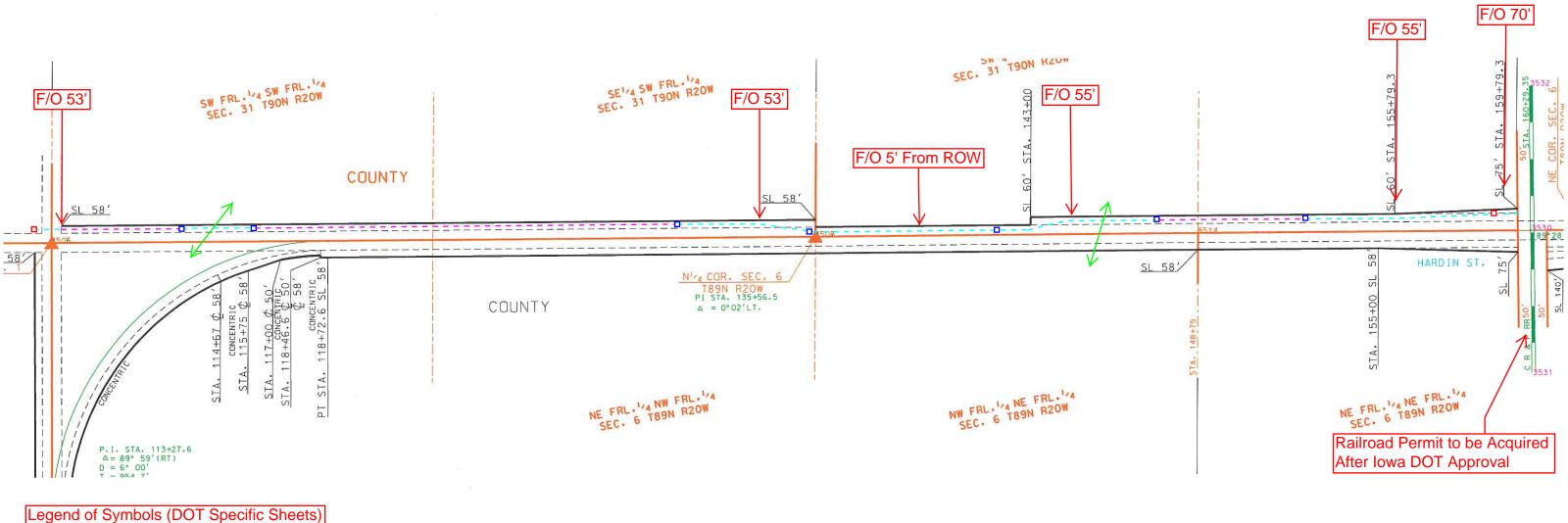






FIBER DESIGN

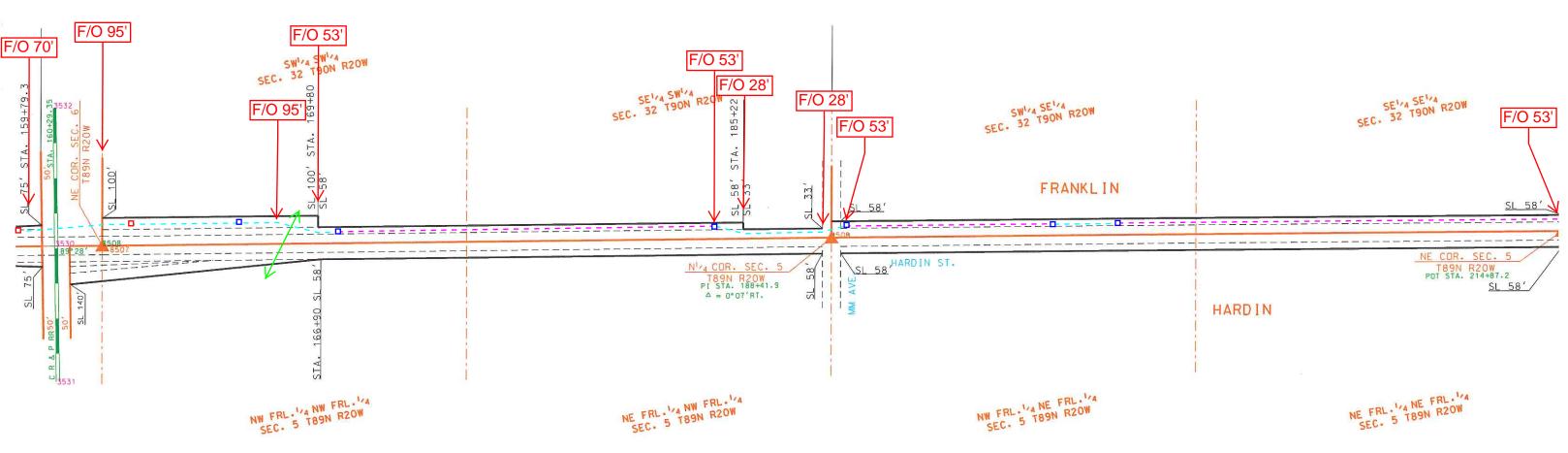




- Bore Pit
- Proposed Handhole
- Conduit Bore
- --- Conduit Plow
- ← Drainage District Tile

Drainage District(DD) Project Notes:

- 1. The DD tiles shown on these plans are only shown as an approx. location and should be field located with the help of the Hardin County DD representative.
- 2. Any potholed tile left unattended is to be covered up until it is backfilled.
- 3. Refer to Hardin County DD office for any related questions.

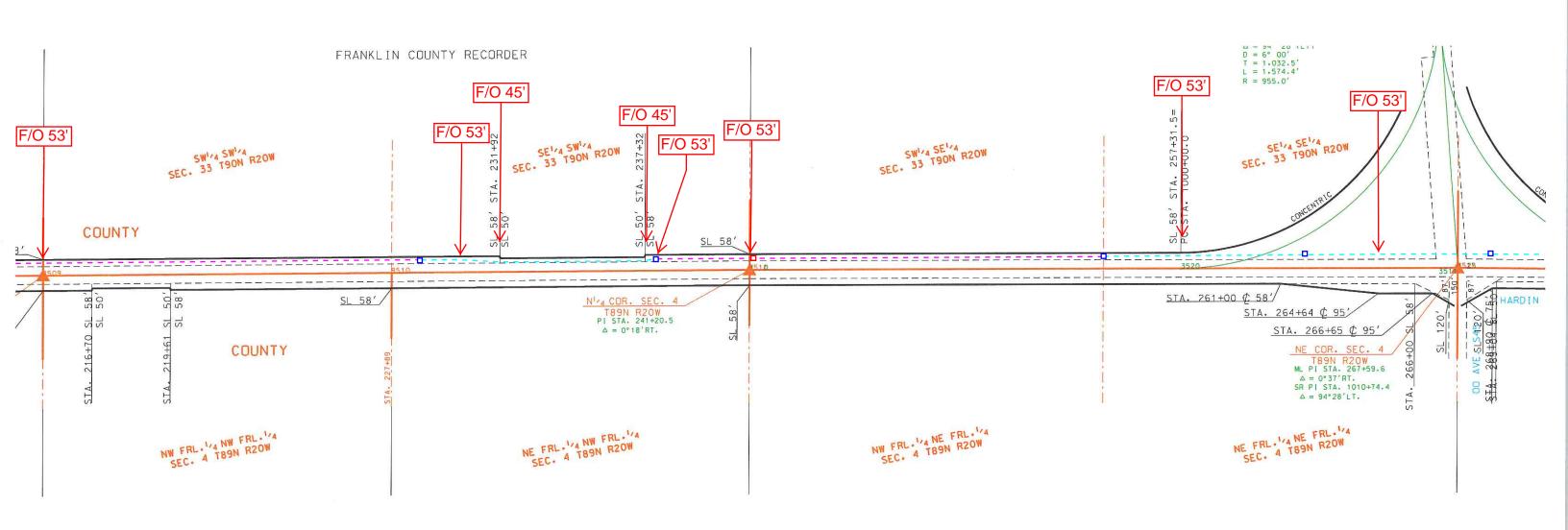


- Bore Pit
- Proposed Handhole
- ----Conduit Bore
- ----Conduit Plow
- Drainage District Tile

Drainage District(DD) Project Notes:

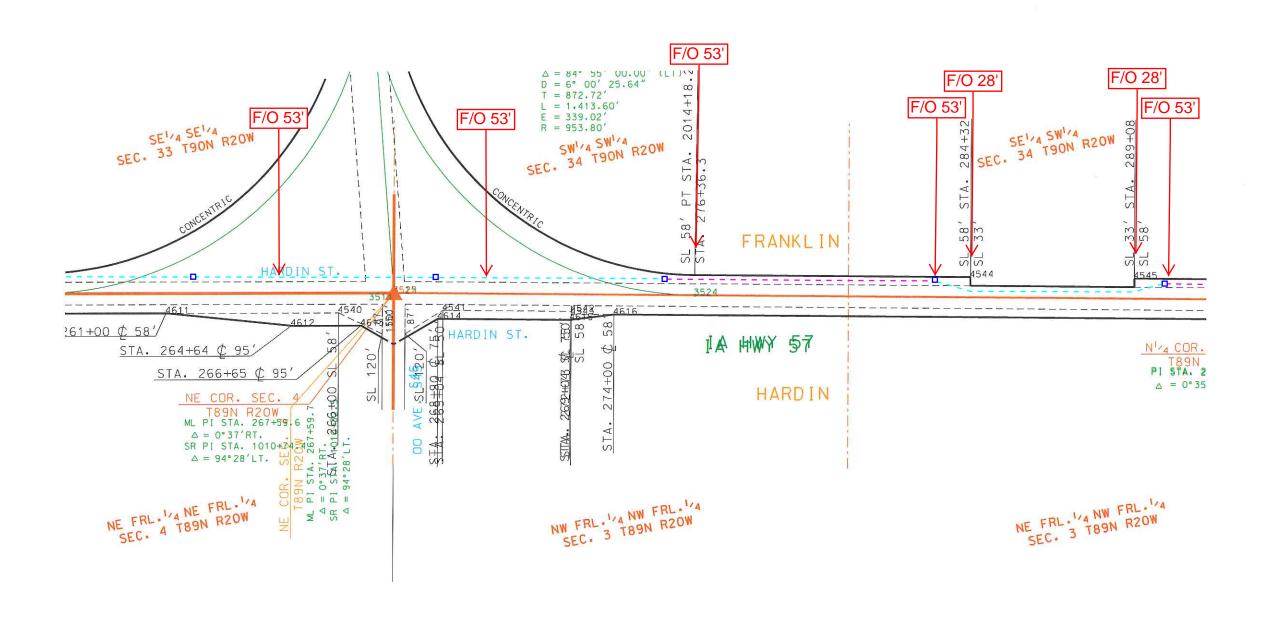
- 1. DD tiles are shown as a green arrow.
- 2. The drainage tiles shown on these plans are only shown as an approx. location and should be field located with the help of the Hardin County DD representative.
- 3. Any pothole left unattended is to be covered up until it is backfilled.
- 4. Refer to Hardin County DD office for any related questions.





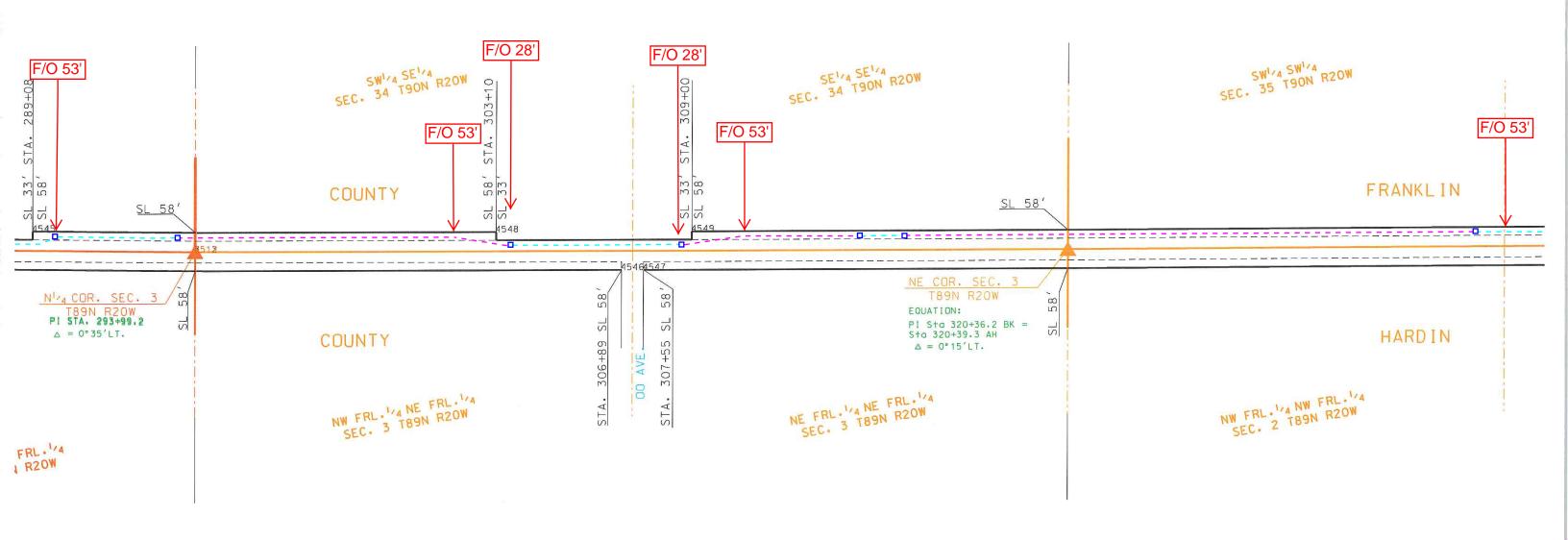
- Bore Pit
- Proposed Handhole
- ----Conduit Bore
- ----Conduit Plow
- ← Drainage District Tile



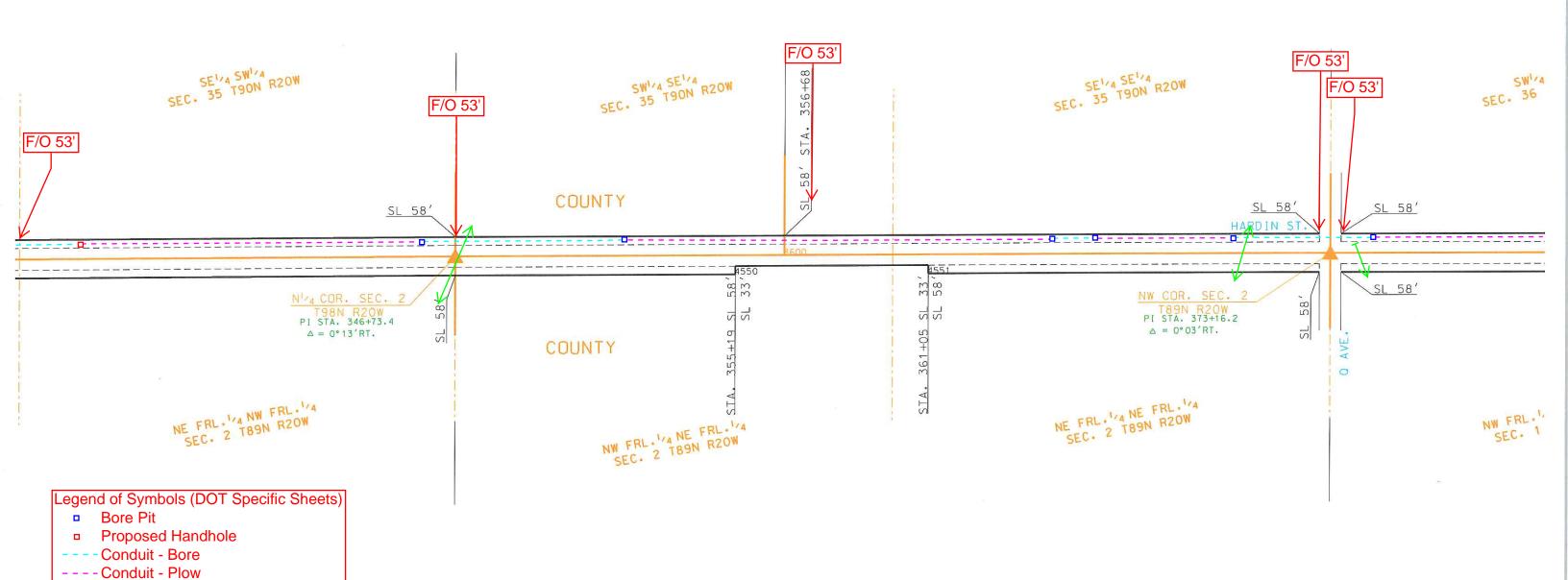


- Bore Pit
- Proposed Handhole
- ----Conduit Bore
- ---- Conduit PlowDrainage District Tile





- Bore Pit
- Proposed Handhole
- ----Conduit Bore
- ----Conduit Plow
- Drainage District Tile

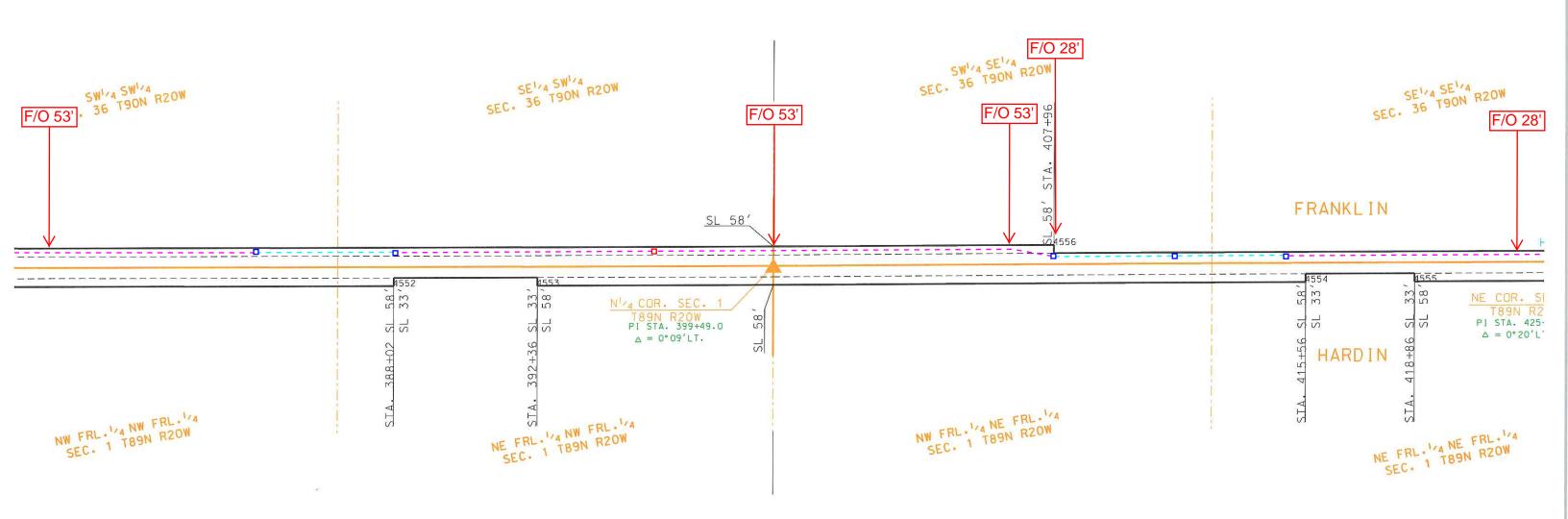


Drainage District(DD) Project Notes:

← Drainage District Tile

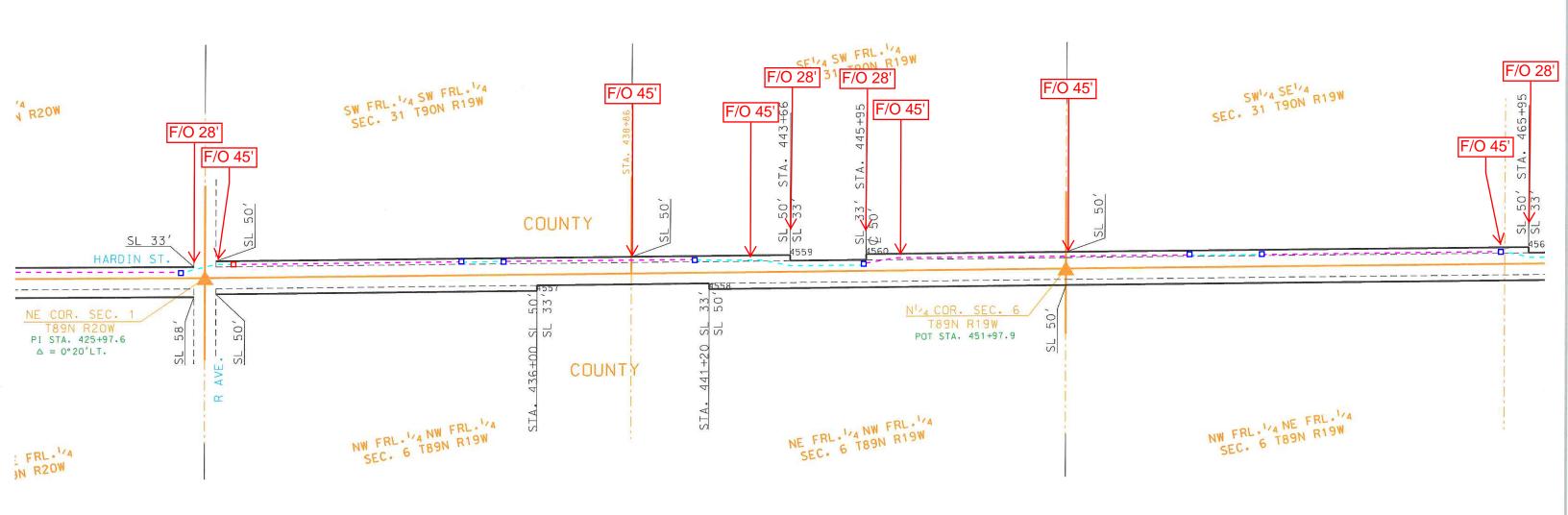
- 1. DD tiles are shown as a green arrow.
- 2. The drainage tiles shown on these plans are only shown as an approx. location and should be field located with the help of the Hardin County DD representative.
- 3. Any pothole left unattended is to be covered up until it is backfilled.
- 4. Refer to Hardin County DD office for any related questions.





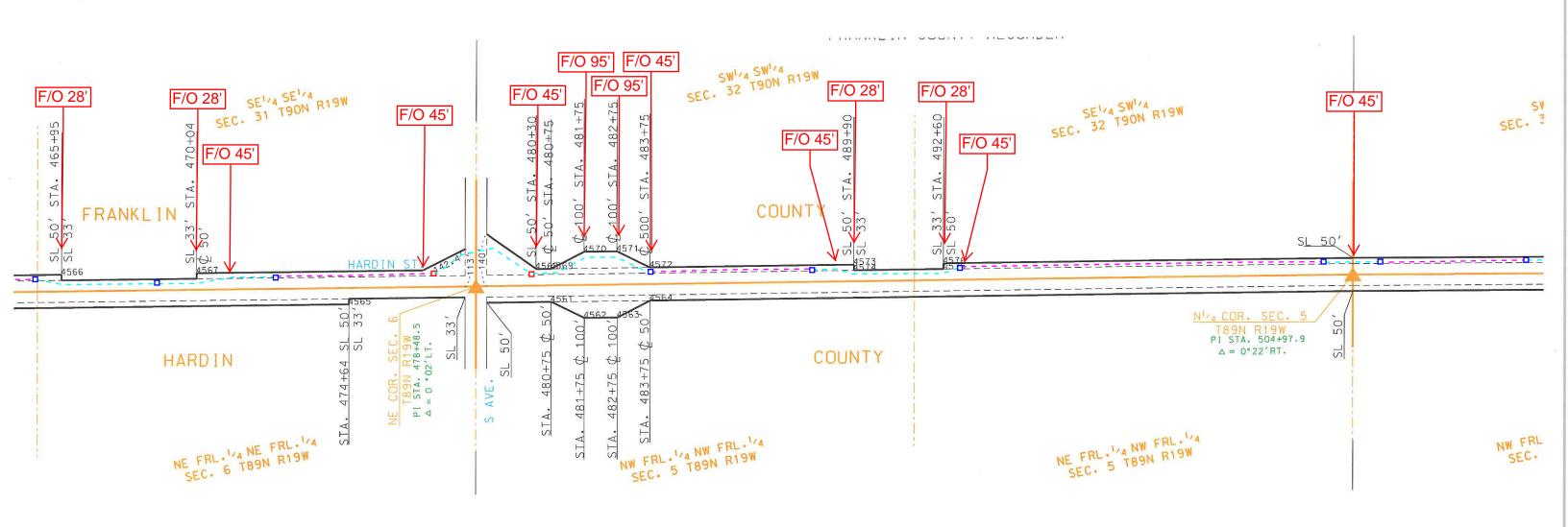
- Bore Pit
- Proposed Handhole
- ----Conduit Bore
- ----Conduit Plow
- ← Drainage District Tile





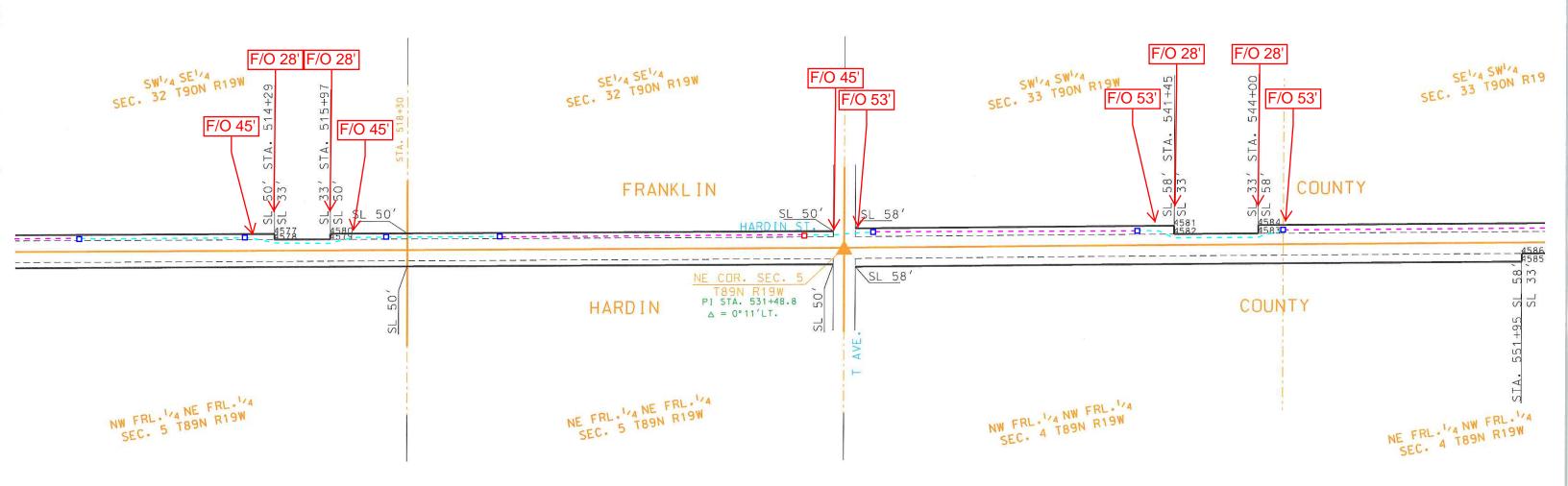
- Bore Pit
- Proposed Handhole
- ----Conduit Bore
- ----Conduit Plow
- ← Drainage District Tile





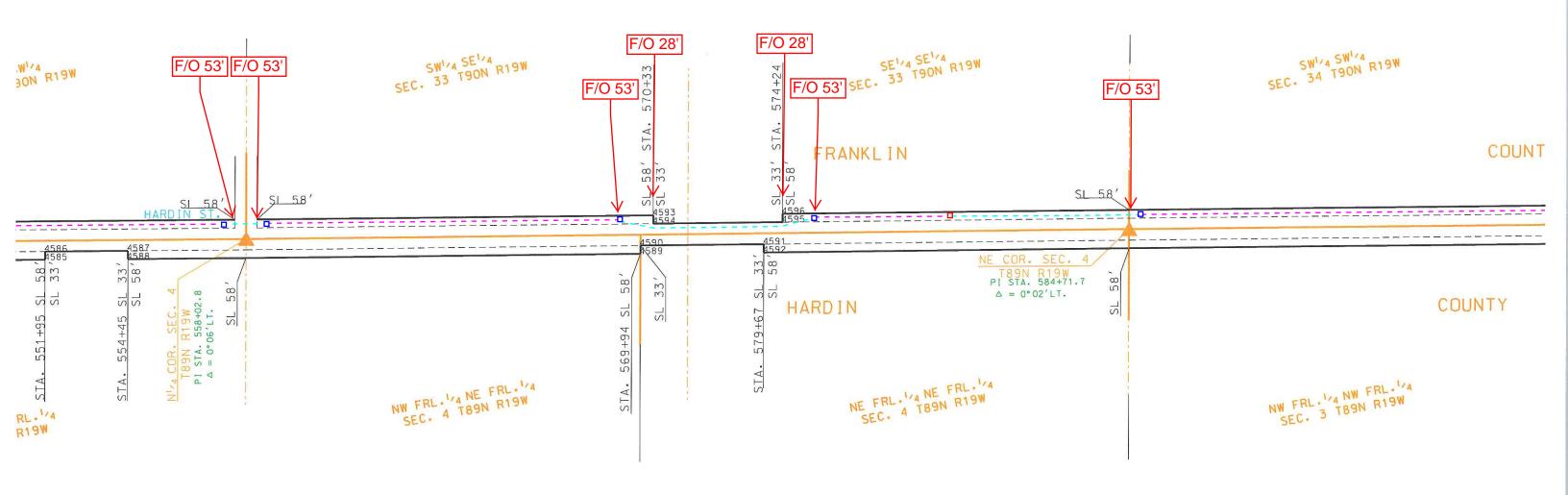
- Bore Pit
- Proposed Handhole
- ----Conduit Bore
- --- Conduit Plow
- Drainage District Tile





- Bore Pit
- Proposed Handhole
- ----Conduit Bore
- ----Conduit Plow
- ← Drainage District Tile

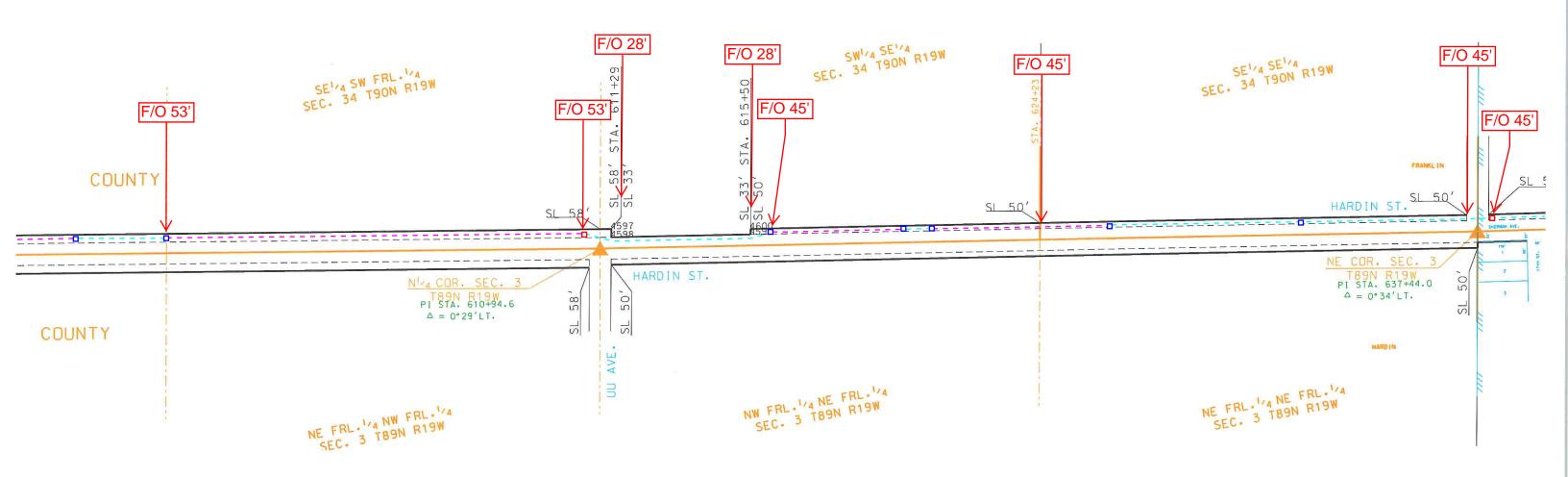




Legend of Symbols (DOT Specific Sheets) Bore Pit Proposed Handhole ----Conduit - Bore

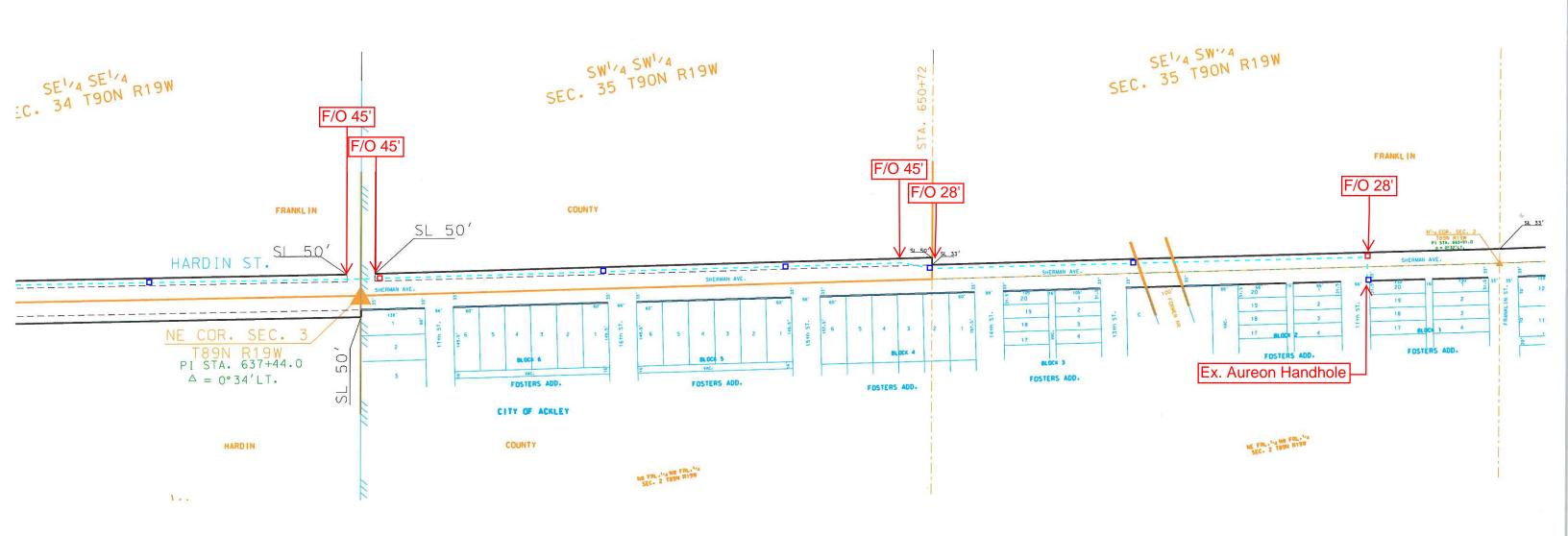
-Conduit - Plow ← Drainage District Tile





Legend of Symbols (DOT Specific Sheets) Bore Pit Proposed Handhole Conduit - Bore Conduit - Plow Drainage District Tile





- Bore Pit
- Proposed Handhole
- ----Conduit Bore
- ----Conduit Plow
- Drainage District Tile